
WEEKLY AWD/CHOLERA SITUATION REPORT - SOMALIA Epidemiological Week 28 (11-17 July 2022)

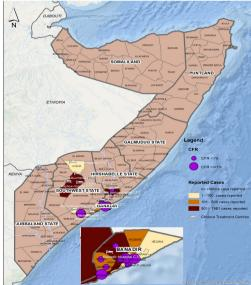


- Uninterrupted cholera transmission has been reported in Benadir region of Somalia since October 2017
- During week 28, 245 new suspected cases and no associated deaths were reported from 24 drought affected districts of Somalia. This represents a 9% reduction in the number of cases reported over the past two weeks (Table 1)
- Since epidemiological week 1 of 2022, a total of 8041 suspected cases of cholera including 37 associated deaths (CFR 0.5%) were reported from 24 district of Somalia
- Since epidemiological week 1, 2022 a cumulative attack rate (CAR) of 205 cases per 100 000 population were reported. Daynile (1489 per 100 000 cases), Dharkenley (821 per 100 000 cases) and Kahda (779 per 100 000 cases) districts in Benadir have reported the highest CAR amongst all the affected districts (Table 2).
- The overall case fatality rate (CFR) of 0.5% was reported from 24 drought-affected districts. However, in 5 of these districts, the CFR exceeded the emergency threshold of ≥1% for emergency settings. These districts include Wanlaweyne (8.3%), Hamarjajab (1.0%), Hawi Wadag (2.0%), Madina (1.1%), Shibis (5.3%) and Kurtunwarey (3.0%)
- Out of the 753 stool samples tested since epidemiological week 1, 2022, a total of 149 samples were tested positive for *Vibrio cholera* serotype Ogawa.





Map 1. Number of reported cholera cases and case fatality rate by district, epidemiological week 1-28, 2022




Summary Statistics

Somalia

World Health

Organization





37 cholera-associated deaths **(CFR 0.5%)** were reported since epidemiological week 1, 2022; **27 (72.9%)** of these deaths were reported in children

Table 2: reported cholera cases, deaths, case fatality rate (CFR) and cumulative attack rate							
(CAR) by districts (epidemiological week 1- 28 2022)							
State/region	Number	District	Cases	Deaths	CFR (%)	Population	Attack Rate (per 100 000 population)
Banadir	1	Abdul Aziz	21	0	0	51 040	41
	2	Bondere	37	0	0	140 872	26
	3	Danyile	1 124	9	0.8	75 499	1489
	4	Dharkenly	517	1	0.2	62 968	821
	5	Hamar Jabjab	112	1	0.9	83 706	134
	6	Hamar Weyn	16	0	0	99 783	16
	7	Hawl Wadag	99	2	2	90 118	110
	8	Heliwa	47	0	0	100 038	47
	9	Hodan	587	2	0.3	164 941	356
	10	Kahda	245	2	0.8	31 455	779
	11	Karan	83	0	0	283 781	29
	12	Madina	636	7	1.1	115 451	551
	13	Shangani	15	0	0	56 143	27
	14	Shibis	19	1	5.3	183 743	10
	15	Waberi	91	0	0	117 189	78
	16	Wardegly	91	0	0	123 536	74
	17	Yaqshid	126	0	0	296 031	43
Southwest	18	Afgoye	695	4	0.6	228 291	304
	19	Baidoa	2 057	0	0	385 120	534
	20	Kurtunwarey	99	3	3	110 661	89
	21	Merka	309	0	0	326 240	95
	22	Hudur	151	0	0	157 336	96
	23	Walawyen	12	1	8.3	263 176	5
Hirshabelle	24	Jowhar	852	4	0.5	368 661	231
Total			8 041	37	0.5	3 915 778	205

Published by World Health Organization (WHO), Country Office, Mogadishu, Somalia For Correspondence: Tel: +252616695096; Email address: emacosomwr@who.int; URL: http://www.emro.who.int/countries/som/index.html