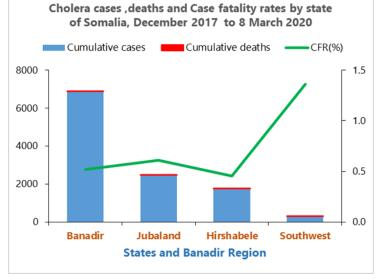
WEEKLY AWD/CHOLERA SITUATION REPORT - SOMALIA



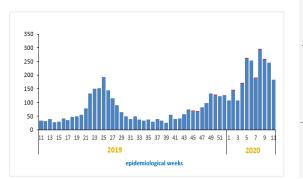
Epidemiological Week 11 (09 to 15 March 2020)

Highlights

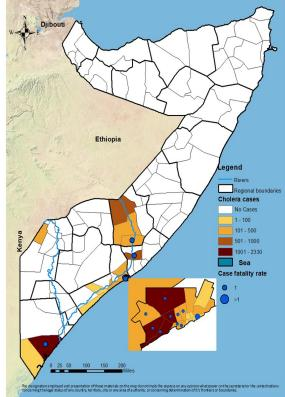
- During week 11, a total of 184 new cases of cholera and 0 death were reported from 17 districts of Banadir, Jowhar district and 3 districts of Hiran regions. No case was reported from other areas
- Since December 2017, a total of 12 071 cumulative cases, including 60 deaths (CFR 0.5%), were reported from three (3) states of Somalia (Hirshabelle, Jubbaland and South West state) and Banadir region
- Since December 2017 a cumulative attack rate of 269 cases per 100 000 population was reported, with Kismayo (Jubbaland) and Daynile (Banadir) districts being the most affected districts
- Though the overall case-fatality rate (CFR) was 0.5%, higher rates were observed in Abdilaziz, Karan and Kurtunwarey districts exceeding the WHO's threshold of <1% case fatality rate
- Of the 1 379 stool samples tested for culture since December 2017, 371 samples were tested positive for Vibrio cholerae serotype Ogawa
- Culture and sensitivity tests performed at the central public health laboratory in Mogadishu, show that the isolated Vibrio cholerae, O1, serotype Ogawa is sensitive to chloramphenicol and tetracycline but resistant to ampicillin and nalidixic acid



Trends of cholera cases in Somalia from week 11 2019 to week 11 2020



Distribution of cholera cases from December 2017 to week 11/2020



Summary of statistics

184 new cases of cholera and 0 deaths were reported during week 11, of which 121 (65.7%) were children under 5 years of age

12 071 cumulative cases including 60 deaths were reported since December 2017 when the outbreak began, of which 7 615 (62.5%) were children under 5 years of age and 5 842 (48.3%) cases were females

2 210 cumulative cases of cholera and five (5) deaths have been reported in 2020

Suspected cholera cases, attack rate, deaths and case-fatality rate by district (December 2017 to 15 March 2020)

State/ region	District	Cases	Population	Deaths	CFR (%)	At- tack Rate
Banadir	Abdul Aziz	24	47,332	1	4.2	51
	Bondere	41	109,840	0	0.0	37
	Dharkenly	1081	163,855	1	0.1	660
	Danyile	1340	93,977	12	0.9	1426
	Hamar Jabjab	374	95,296	2	0.5	392
	Hamar Weyn	91	100,088	0	0.0	91
	Hawal Wadag	273	118,585	1	0.4	230
	Heliwa	59	131,341	0	0.0	45
	Hodan	1479	251,045	2	0.1	589
	Kahda	169	112,130	1	0.6	151
	Karan	113	253,106	1	0.9	45
	Madina	1428	173,573	5	0.4	823
	Shangani	21	43,775	0	0.0	48
	Shibis	22	172,842	0	0.0	13
	Waberi	236	100,540	2	0.8	235
	Wardegly	266	128,159	2	0.8	208
	Yaqshid	127	314,160	0	0.0	40
Hirshabelle	Belet Weyne	886	222,251	6	0.7	399
	Bulo Burti	168	95,403	0	0.0	176
	Jowhar	179	73861	1	0.6	242
Jubaland	Belet Hawa	882	291,189	4	0.5	303
	Kismayo	117	108,876	0	0.0	107
	Badade	2,330	139,585	15	0.6	1669
South West	Afgoi	30	45,956	0	0.0	65
	Brava	153	263,633	0	0.0	58
	Kurtunwaarey	14	111,433	0	0.0	13
	Marka	31	211,924	4	12.9	15
Total		12,071	4,484,786	60	0.5	269

* Case fatality rate >1% has been highlighted as red * Banadir is not classified as a state

Published by World Health Organization (WHO), Country Office, Mogadishu, Somalia

For Correspondence: Tel: +252616695096; Email address: emacosomwr@who.int; URL: http://www.emro.who.int/countries/som/index.html